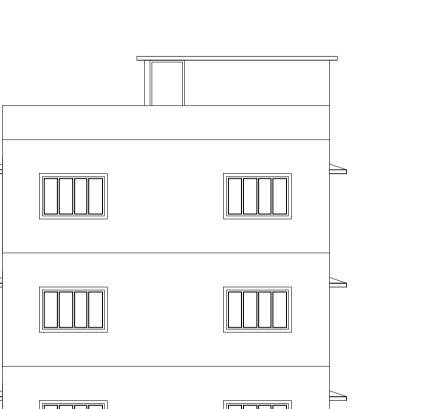
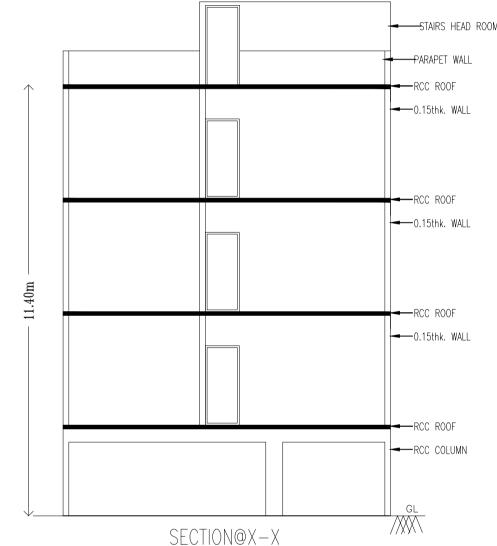
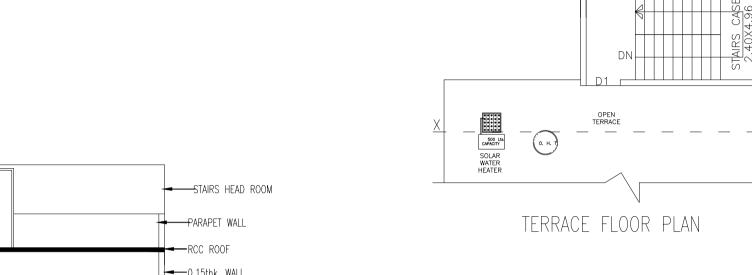
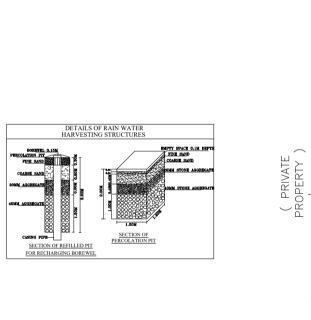


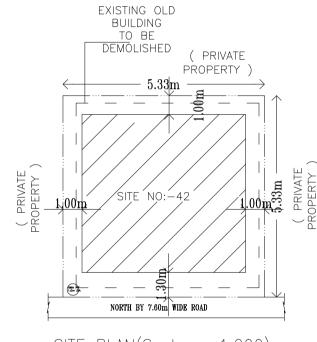
STILT FLOOR PLAN











SITE PLAN(Scale = 1:200)

Block :A (S M MEHBOOB)

ELEVATION

Floor Name	Total Built Up Area (Sq.mt.)			Proposed FAR Area (Sq.mt.)	Total FAR Area	Tnmt (No.)
	Alea (Sq.IIII.)	StairCase	Parking	Resi.	(Sq.mt.)	
Terrace Floor			0.00	0.00	0.00	00
Second Floor	63.19	0.00	0.00	63.19	63.19	01
	63.19				63.19	01
Ground Floor	63.19	0.00		63.19	63.19	01
	72.40	0.00	65.32	0.00	7.08	00
	274.85	12.88	65.32			03
Total Number of Same Blocks	1					
Total:	274.85	12.88	65.32	189.57	196.65	03

SCHEDULE OF JOINERY:

BLOCK NAME	NAME	LENGTH	HEIGHT	NOS
A (S M MEHBOOB)	D2	0.75	2.10	03
A (S M MEHBOOB)	D1	0.90	2.10	06
A (S M MEHBOOB)	MD	1.05	2.10	03

SCHEDULE OF JOINERY:

BLOCK NAME	NAME	LENGTH	HEIGHT	NOS
A (S M MEHBOOB)	V	1.00	1.20	03
A (S M MEHBOOB)	W	1.80	1.20	03
A (S M MEHBOOB)	W	2.76	1.20	01
A (S M MEHBOOB)	W	2.78	1.20	01
A (S M MEHBOOB)	W	2.82	1.20	01
A (S M MEHBOOB)	W	3.31	1.20	03
A (S M MEHBOOB)	W	3.55	1.20	03

UnitBUA Table for Block :A (S M MEHBOOB)

FLOOR	Name	UnitBUA Type	UnitBUA Area	Carpet Area	No. of Rooms	No. of Tenement
FIRST FLOOR PLAN	FLAT-02	FLAT	50.31	46.06	4	1
SECOND FLOOR PLAN	FLAT	FLAT	50.31	46.06	4	1
GROUND FLOOR PLAN	FLAT-01	FLAT	50.31	46.06	4	1
Total:	-	-	150.93	138.18	12	3

Block USE/SUBUSE Details

,				
Block Name	Block Use	Block SubUse	Block Structure	Block Land Use Category
A (S M MEHBOOB)	Residential	Plotted Resi development	Bldg upto 11.5 mt. Ht.	R

Required Parking(Table 7a)

	Block	Туре	SubUse	Area	Un	its		Car	
	Name	l iybe	SubUse	(Sq.mt.)	Reqd.	Prop.	Reqd./Unit	Reqd.	Prop.
	A (S M MEHBOOB)	Residential	Plotted Resi development	50 - 225	1	-	1	3	-
		Total :		•	1	-	•	3	3

Parking Check (Table 7b)

Vehicle Type	R	eqd.	Achieved	
verlicie i ype	No.	Area (Sq.mt.)	No.	Area (Sq.mt.)
Car	3	41.25	3	41.25
Total Car	3	41.25	3	41.25
TwoWheeler	-	13.75	0	0.00
Other Parking	-	-	-	24.07
Total		55.00		65.32

Approval Condition:

This Plan Sanction is issued subject to the following conditions

1. Sanction is accorded for the Residential Building at NO:-42, , 6th CROSS , KANAKANAGARA

a).Consist of 1Stilt + 1Ground + 2 only.

2. Sanction is accorded for Residential use only. The use of the building shall not be deviated to any

3.65.32 area reserved for car parking shall not be converted for any other purpose.

4.Development charges towards increasing the capacity of water supply, sanitary and power main has to be paid to BWSSB and BESCOM if any.

5. Necessary ducts for running telephone cables, cubicles at ground level for postal services & space for dumping garbage within the premises shall be provided.

6. The applicant shall INSURE all workmen involved in the construction work against any accident / untoward incidents arising during the time of construction.

7. The applicant shall not stock any building materials / debris on footpath or on roads or on drains.

The debris shall be removed and transported to near by dumping yard. 8. The applicant shall maintain during construction such barricading as considered necessary to prevent dust, debris & other materials endangering the safety of people / structures etc. in

& around the site. 9. The applicant shall plant at least two trees in the premises.

10.Permission shall be obtained from forest department for cutting trees before the commencement

11.License and approved plans shall be posted in a conspicuous place of the licensed premises. The building license and the copies of sanctioned plans with specifications shall be mounted on a frame and displayed and they shall be made available during inspections. 12.If any owner / builder contravenes the provisions of Building Bye-laws and rules in force, the Architect / Engineer / Supervisor will be informed by the Authority in the first instance, warned in the second instance and cancel the registration if the same is repeated for the third time. 13. Technical personnel, applicant or owner as the case may be shall strictly adhere to the duties and responsibilities specified in Schedule - IV (Bye-law No. 3.6) under sub section IV-8 (e) to (k). 14. The building shall be constructed under the supervision of a registered structural engineer. 15.On completion of foundation or footings before erection of walls on the foundation and in the case of columnar structure before erecting the columns "COMMENCEMENT CERTIFICATE" shall be obtained. 16.Drinking water supplied by BWSSB should not be used for the construction activity of the building. 17. The applicant shall ensure that the Rain Water Harvesting Structures are provided & maintained in

having a minimum total capacity mentioned in the Bye-law 32(a). 18.If any owner / builder contravenes the provisions of Building Bye-laws and rules in force, the authority will inform the same to the concerned registered Architect / Engineers / Supervisor in the first instance, warn in the second instance and cancel the registration of the professional if the same

good repair for storage of water for non potable purposes or recharge of ground water at all times

is repeated for the third time. 19. The Builder / Contractor / Professional responsible for supervision of work shall not shall not materially and structurally deviate the construction from the sanctioned plan, without previous approval of the authority. They shall explain to the owner's about the risk involved in contravention of the provisions of the Act, Rules, Bye-laws, Zoning Regulations, Standing Orders and Policy Orders of

20.In case of any false information, misrepresentation of facts, or pending court cases, the plan sanction is deemed cancelled.

Special Condition as per Labour Department of Government of Karnataka vide ADDENDUM

1.Registration of

Applicant / Builder / Owner / Contractor and the construction workers working in the construction site with the "Karnataka Building and Other Construction workers Welfare Board"should be strictly adhered to

(HosadaagiHoodike) Letter No. LD/95/LET/2013, dated: 01-04-2013 :

2.The Applicant / Builder / Owner / Contractor should submit the Registration of establishment and list of construction workers engaged at the time of issue of Commencement Certificate. A copy of the same shall also be submitted to the concerned local Engineer in order to inspect the establishment and ensure the registration of establishment and workers working at construction site or work place. 3. The Applicant / Builder / Owner / Contractor shall also inform the changes if any of the list of workers engaged by him.

4.At any point of time No Applicant / Builder / Owner / Contractor shall engage a construction worker in his site or work place who is not registered with the "Karnataka Building and Other Construction workers Welfare Board".

Note:

1.Accommodation shall be provided for setting up of schools for imparting education to the children o f construction workers in the labour camps / construction sites.

2.List of children of workers shall be furnished by the builder / contractor to the Labour Department which is mandatory.

3. Employment of child labour in the construction activities strictly prohibited.

4. Obtaining NOC from the Labour Department before commencing the construction work is a must. 5.BBMP will not be responsible for any dispute that may arise in respect of property in question. 6.In case if the documents submitted in respect of property in question is found to be false or fabricated, the plan sanctioned stands cancelled automatically and legal action will be initiated.

The plans are approved in accordance with the acceptance for approval by the Assistant Director of town planning (EAST) on date:18/07/2019 vide lp number: BBMP/Ad.Com./FST/0354/19-20 to terms and conditions laid down along with this building plan approval.

Validity of this approval is two years from the date of issue.

ASSISTANT DIRECTOR OF TOWN PLANNING (EAST

BHRUHAT BENGALURU MAHANAGARA PALIKE

COLOR INDEX

PLOT BOUNDARY ABUTTING ROAD

> PROPOSED WORK (COVERAGE AREA) EXISTING (To be retained)

EXISTING (To be demolished)



SCALE: 1:100

	AREA STATEMENT (BBMP)	VERSION NO.: 1.0.9				
	ANLA STATEMENT (DBMF)	VERSION DATE: 01/11/2018				
	PROJECT DETAIL:					
	Authority: BBMP	Plot Use: Residential				
	Inward_No: BBMP/Ad.Com./EST/0354/19-20	Plot SubUse: Plotted Resi development				
	Application Type: Suvarna Parvangi	Land Use Zone: Residential (Main)				
	Proposal Type: Building Permission	Plot/Sub Plot No.: NO:-42,				
	Nature of Sanction: New	City Survey No.: -				
	Location: Ring-II	Khata No. (As per Khata Extract): 42				
	Building Line Specified as per Z.R: NA	PID No. (As per Khata Extract): 96-128-42				
	Zone: East	Locality / Street of the property: 6th CROSS	S , KANAKANAGARA,			
	Ward: Ward-022					
	Planning District: 216-Kaval					
	Byrasandra					
	AREA DETAILS:	·	SQ.MT.			
	AREA OF PLOT (Minimum)	(A) (A-Deductions)	113.64			
	NET AREA OF PLOT	113.64				
	COVERAGE CHECK					
	Permissible Coverage area (75.00 %)	85.23				
	Proposed Coverage Area (63.71 %)	72.40				
	Achieved Net coverage area (63.71	,	72.40			
	Balance coverage area left (11.29 %		12.83			
	FAR CHECK					
	Permissible F.A.R. as per zoning regu		198.86			
	Additional F.A.R within Ring I and II (0.00			
d.	Allowable TDR Area (60% of Perm.F.		0.00			
u.	Allowable max. F.A.R Plot within 150	Mt radius of Metro station (-)	0.00			
	Total Perm. FAR area (1.75)		198.86			
	Residential FAR (96.40%)		189.58			
	Proposed FAR Area	196.66				
	Achieved Net FAR Area (1.73)		196.66			
	Balance FAR Area (0.02)	2.20				
	BUILT UP AREA CHECK		•			
	Proposed BuiltUp Area		274.85			
	Achieved BuiltUp Area		274.85			

Approval Date: 07/18/2019 3:21:06 PM

Payment Details

Sr No.	Challan	Receipt	Amount (INR)	Payment Mode	Transaction	Payment Date	Remark
	Number	Number	(,	,	Number	,	T to man
	DDMD/0770/CLI/40-00	DDMD/0770/CLU40 00	4070.0	Online	8702218401	07/05/2019	
1	BBMP/8778/CH/19-20	BBMP/8778/CH/19-20	1279.9			6:20:03 PM	-
	No.	Head			Amount (INR)	Remark	
	1	Scrutiny Fee			1279.9	-	

FAR &Tenement Details

Block	No. of Same Bldg	Total Built Up Area (Sq.mt.)	Deductions (A	rea in Sq.mt.)	Proposed FAR Area (Sq.mt.)	Total FAR Area (Sq.mt.)	Tnmt (No.)	
			StairCase	Parking	Resi.			
A (S M MEHBOOB)	1	274.85	12.88	65.32	189.57	196.65	03	
Grand Total:	1	274.85	12.88	65.32	189.57	196.65	3.00	

OWNER / GPA HOLDER'S SIGNATURE

OWNER'S ADDRESS WITH ID NUMBER & CONTACT NUMBER:

MR. S M MEHBOOB 42, 6th CROSS,


KANAKANAGARA, 42, 6th CROSS,

> KANAKANAGARA, BANGAORE

ARCHITECT/ENGINEER /SUPERVISOR 'S SIGNATURE

MEHBOOB BASHA 03,6TH CROSS, 5TH MAIN, VENKATARANGAPURAM, BANGALOPE

E-3150/2007-08



PROJECT TITLE:

PLAN OF THE PROPOSED RESIDENTIAL BUILDING AT SITE NO:-42, 6th CROSS ,KANAKANAGARA,BANGAORE, WARD NO-22, PID NO: 96-128-42.

DRAWING TITLE:	1943662236-05-07-2019 02-23-03\$_\$MEHBOOB	
SHEET NO · 1	M	

OHEFT NO .